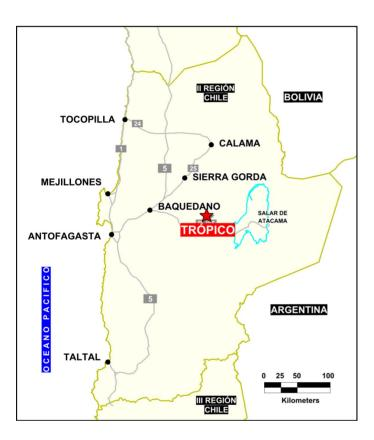
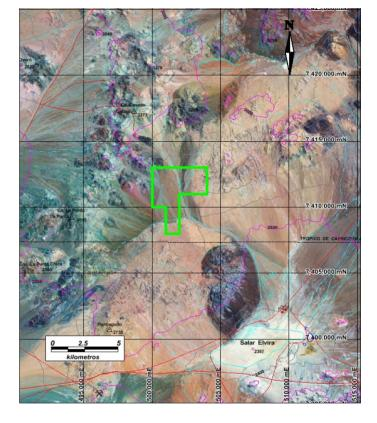


SUMMARY

West of the Gaby copper mine in the Paleocene-Eocene copper belt although 95% covered, edge of outcrops show anomalous copper values.

Work on adjacent concessions completed by Anglo American.





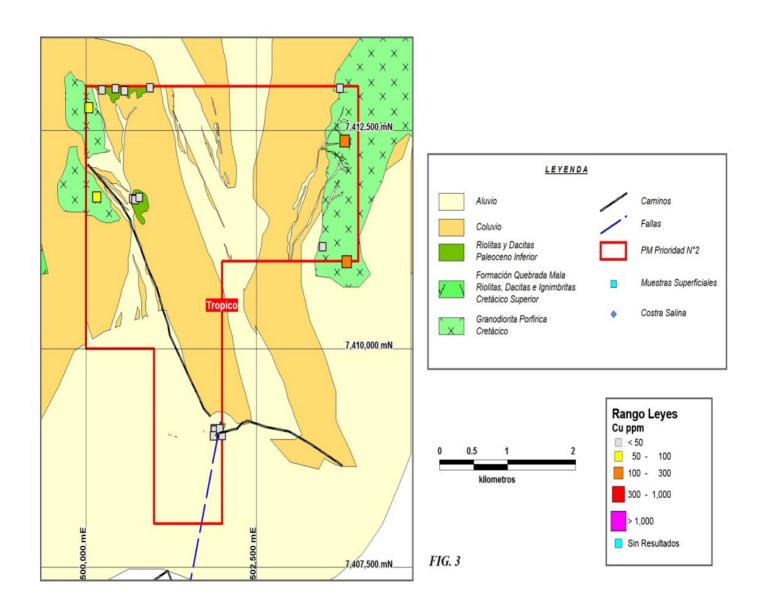
HIGHLIGHTS

Central Northing (UTM):	7412000
Central Easting (UTM):	501700
Elevation (masl):	2720
Metal(s):	Cu
Deposit Style:	porphyry
Exploration Stage	Generative Exploration
Area (hectares)	1200
Nearest Project:	Gaby (Codelco)
Historical:	-

EXPLORATION WORK

Geological Mapping:	1:25000
Geochemical Samples:	18
Trenching	N/A
Channel Samples	N/A
Geophysics:	N/A
RC Drill holes	N/A
DDH Drill holes:	N/A
Total drilling:	N/A
Other:	90% covered





CONTACT DETAILS

Jose Dias Cifuentes New Metal Business Director jose.dias.cifuentes@sqm.com +56 9 7465 7359

7:640.50

Ricardo Gonzalez Montecinos Metal Business and Exploration Manager ricardo.gonzalez.montecinos@sqm.com +56 9 6320 7257 www.sqm.com